A Proposal to Preserve and Enhance the Beaver River Trail

Presented by the Beaver River Trail Working Group






Dec 16 2024 vote:

"Council does not support the execution of a Municipal Land Use Agreement for the upgrade of Alice Street East to municipal standards in order to provide lot frontage and access to a proposed lot through Consent Application B09-2024."

Vote carried 6 - 0

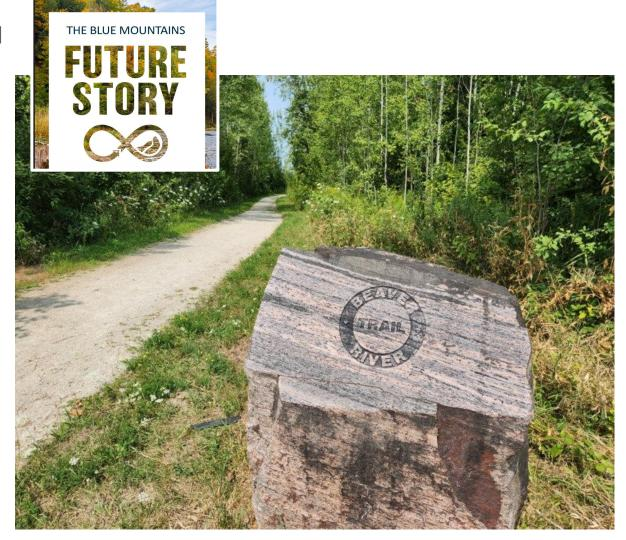
Thank you!





Meet the Beaver River Trail Working Group.

- Powered by our community expertise and passion.
- Taking our lead from
 The Blue Mountains
 Future Story, Leisure &
 Activities Plan and the
 Official Plan
- Collaborating with town staff



Our Ask Today

We request that Council enact a stop-up-and-close by-law under section 34 of the Municipal Act for the following road allowances:

Russell Street.
From Arthur Taylor Lane to Grey St. S

Alice Street East.
From its current dead-end to its terminus at Russell St





THIS ACTION ALIGNS WITH:

- ✓ MASTER TRANSPORTATION PLAN
- ✓ NATURAL ASSET PLAN
- ▼ TBM FUTURE STORY



FEASIBILITY

Servicing



Present satellite image



Part 2

The Beaver River Trail and the Big Picture






Corridor Parks connecting neighbourhoods, business and community services





Opportunities exist



Bringing design to this opportunity



Our ask is: Stop up and Close Alice St and Russell St.

Preserve The Beaver River Trail

Thank you.

Beaver River Trail Working Group

